Deschampsia cespitosa subsp. parviflora (Poaceae) - an under-recorded woodland grass

Andy Amphlett*
Grantown on Spey, Scotland

*Corresponding author: Andy Amphlett, email: amphlett1958@gmail.com

This pdf constitutes the Version of Record published on 21st May 2019

Abstract

Deschampsia cespitosa (L.) P. Beauv. subsp. parviflora (Thuill.) Dumort was, to British and Irish botanists, a little known taxon prior to1988, and current distribution mapping shows a marked geographical recording bias. It is confirmed as being primarily a woodland taxon, at low altitudes; modal mean altitude 50-75 m AOD, with 97% of locations at ≤300 m AOD. A combination of woodland or shaded habitat, bright green narrow leaves, and delicate panicle, with small spikelets, is suggestive of subsp. parviflora. In combination, degree of leaf blade scabridity on the adaxial surface, appearance of papillae on flat surfaces of adaxial ridges of the leaf, and spikelet length, provide the most reliable means of distinguishing this subspecies from subsp. cespitosa. There is no reason to suspect that subsp. parviflora is increasing, rather it had previously been overlooked.

Key Words

Identification; recording bias; altitudinal range; habitat; tufted hair-grass.

Introduction

In British and Irish Floras, *Deschampsia cespitosa* (L.) P. Beauv. subsp. *parviflora* (Thuill.) Dumort, was first mentioned (at varietal level) in the first edition of the Flora of the British Isles (Clapham et al 1952). However, it was not until the more detailed account in the Plant Crib (McAllister 1988), that this taxon became more widely known, and there was a rapid increase in recording, as documented by records in the Distribution Database maintained by the Botanical Society of Britain and Ireland (https://database.bsbi.org/), henceforth referred to as the 'BSBI database' (Fig. 1).

Although aware of subsp. *parviflora*, it was not until 2015 that I first found distinctive examples of this subspecies, at two sites in Derbyshire (v.c.57). This encouraged me to follow up an old Easterness (v.c.96) record in 2016, but without success. On 1st June 2017, accompanied by Linda Henderson, I visited an area of woodland at Ferness in the valley of the River Findhorn (v.c.96) to see a newly found population of Bird's-nest Orchid *Neottia nidus-avis*. Almost as soon as we entered the wood, we came across tens of small tussocks of a non-flowering graminoid plant, with bright grass-green, narrow leaves (Fig. 2), that I initially took to be Remote Sedge *Carex remota*, a rather local species in north Scotland. On closer examination of the leaves, and pulling apart an unopened inflorescence, I

realised the tussocks were of D. cespitosa. I returned on 11th June, when several tussocks had \pm open panicles, to collect specimens for closer examination, confirming that the plants were indeed D. cespitosa subsp. parviflora.

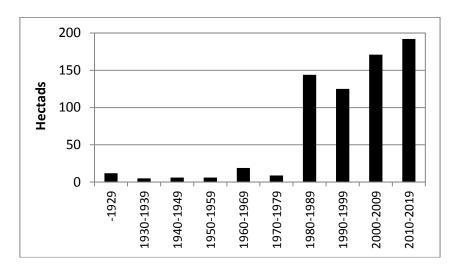


Figure 1. *Deschampsia cespitosa* subsp. *parviflora*. Number of hectads per decade in GB and Ireland, based on records in the BSBI database.



Figure 2. *Deschampsia cespitosa* subsp. *parviflora*: Ferness (River Findhorn) (v.c.96) June 2017.

During June 2017, I found additional stands of *D. cespitosa* subsp. *parviflora* at three more locations in the River Findhorn valley, and beside a tributary of this river (Fig. 3). I also found plants at a single site in Glen Affric (v.c.96). In July 2017, I found plants at an additional site in v.c.57 and in Staffordshire (v.c.39).



Figure 3. Deschampsia cespitosa subsp. parviflora: Tomnarroch Burn (v.c.96)
June 2017.

Distribution

On current knowledge, within the BSBI recording area, *D. cespitosa* subsp. *parviflora* is almost restricted to England, Wales and Scotland, which account for 98% of the recorded hectad range (Table 1). There is a single record from the Isle of Man (v.c.71) collected in 1950. There are no records from the Channel Isles (v.c.113).

In Ireland, there are un-localised 1967 / 1968 records from woodland in Co. Clare (H09), North Kerry (H02) and Co. Cavan (H30), (Farragher 1969); these are not included in Table 1. The first localised record was in 1999 (Dines 2000) in a 'wonderful fragment of deciduous woodland south of Easky' (Co. Sligo). In N. Ireland, John Harron reported this subspecies from Co. Armagh (H37) in 2005, and in four hectads in Co. Antrim (H39) between 2006 and 2016.

In Scotland, excluding the author's recent finds, there are 41 distinct records, from 37 locations, in 34 hectads, in 14 vice-counties. There are concentrations of

records in Fife (v.c.85) 11 hectads, and in Ayrshire (v.c.75) 5 hectads. North of the central belt, all but one of the post-1999 records are by the author or George Ballantyne.

Table 1. *Deschampsia cespitosa* subsp. *parviflora*. Number of hectads up to and post-1999. Based on records in the BSBI database.

	Pre-		
	2000	2000-	Total
England	194	249	352
Wales	29	28	49
Scotland	29	9	36
N. Ireland	0	5	5
Ireland	1	0	1
Isle of Man	1	0	1

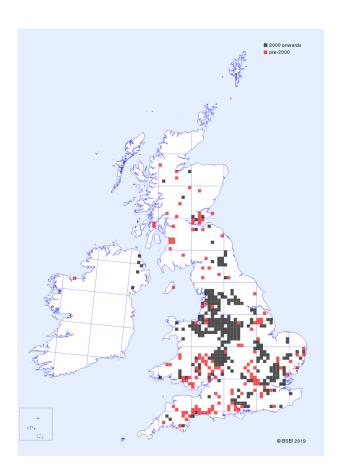


Figure 4. *Deschampsia cespitosa* subsp. *parviflora* hectad distribution map. (From BSBI database 14/2/2019). Black (post-1999), red (pre-2000).

The hectad distribution map (Fig. 4), is strongly suggestive of a geographical recording bias, with marked concentrations of records in (inter alia) Worcestershire (v.c.37), Denbighshire (v.c.50), Derbyshire (v.c.57), Cheshire (v.c.58), and South and West Lancashire (v.c.s 59, 60). The recording bias is especially pronounced post-1999.

Habitat

Floras and other published accounts broadly agree on the habitat within which this subspecies occurs: woodland on heavy soils (Clapham et al 1987); woods & shady hedgerows (Stace 2019); woods & shady places, especially on heavy soils (Sell & Murrell 1996); lowland woods on heavy soils (Cope and Gray 2009); lowland woodland (Parnell and Curtis 2012); damp shady places on heavy soils (Hubbard 1984); shaded places in ancient woodland (McAllister 1998). Of the 1550 records of *D. cespitosa* subsp. *parviflora* on the BSBI database (DDb) (at February 2019), 150 records have some indication of habitat. Of these 150 records, 130 (87%) refer to woodland or shade. Habitat and associated species of populations of *D. cespitosa* subsp. *parviflora* found by the author in 2017, are summarised in Table 2.

Table 2. Habitat and associated species of populations of *D. cespitosa* subsp. *parviflora* found by the author in 2017 in v.c.s 39, 57 and 96.

VC	Locality	Grid reference	Habitat & associated species
39	Coldwall Bridge (S. of)	SK14874958	On bank by track under <i>Acer</i> pseudoplatanus, Crataegus monogyna, Fraxinus excelsior and Ulmus glabra, with Circaea lutetiana and Mercurialis perennis.
39	Coldwall Bridge (SW of)	SK14844963	Bank by track under <i>C. monogyna</i> & <i>Rosa sp.</i> .
39	Coldwall Bridge (SE of)	SK15224959	Under <i>A. pseudoplatanus</i> & <i>U. glabra</i> , with <i>Dryopteris filix-mas</i> , <i>Epilobium montanum</i> , <i>Galium odoratum</i> , <i>Geranium robertianum</i> , <i>Hypericum hirsutum</i> , <i>M. perennis</i> , <i>Rubus fruticosus agg.</i> .
57	Miller's Dale	SK138731	In north facing woodland, with Sanicula europaea.
57	Carsington Water: Shiningford Farm (SE of)	SK24635226	In woodland by FP.
57	Carsington Water: Sheepwash Car Park (NE of)	SK25035297	In woodland with <i>Bromopsis ramosa</i> , <i>Dryopteris dilatata</i> , <i>F. excelsior</i> , <i>Geum</i> <i>urbanum</i> , <i>R. fruticosus agg</i> ., <i>Sambucus</i> <i>nigra</i> , <i>Urtica dioica</i> .
57	Via Gellia	SK265565	In north facing woodland, with Melica uniflora.
96	Allt na Ciche (W. side of)	NH12091922	Under Alnus glutinosa, close to burn.
96	River Findhorn (S. side): Dulsie Bridge (upstream of)	NH92664042	On steep flushed slope under <i>A. glutinosa</i> . Associate species incl. <i>Veronica montana, Circaea x intermedia, Stellaria holostea, Carex remota. Stellaria nemorum</i> a few metres away.

96	River Findhorn (SE side): Dulsie Bridge (upstream of)	NH92844056 NH92844057	Flushed slope in woodland above river. Associate species incl. <i>Carex laevigata</i> , <i>C. remota</i> , <i>Crepis paludosa</i> . Canopy of <i>A. glutinosa</i> & <i>Salix caprea</i> .
96	River Findhorn (S. side): Dulsie Bridge (upstream of)	NH92674041	On grassy slope, open area in woodland, above river. Associate species incl. Oreopteris limbosperma, S. holostea, Holcus mollis, Rumex acetosa.
96	Tomnarroch Burn (E. of)	NH96214406	In flushed <i>A. glutinosa</i> woodland on slope near burn.
96	Ferness (W. of)	NH96174486	In damp woodland. Associated species <i>Ajuga reptans, Ranunculus repens, Veronica chamaedrys,</i> with occasional <i>Lysimachia nemorum.</i> Canopy of <i>Betula pubescens</i> & <i>F. excelsior.</i>
96	Cairnglass (SW of)	NH96044666 NH96064665	On flushed slope under <i>A. glutinosa</i> . Associate species incl. <i>A. reptans</i> , <i>Blechnum spicant</i> , <i>Caltha palustris</i> , <i>C. laevigata</i> , <i>Carex paniculata</i> , <i>Chrysosplenium oppositifolium</i> , <i>Dryopteris affinis agg.</i> , <i>D. dilatata</i> , <i>G. robertianum</i> , <i>H. mollis</i> , <i>Juncus effusus</i> , <i>Oxalis acetosella</i> , <i>R. acetosa</i> .

Altitudinal range

There are records of *D. cespitosa* subsp. *parviflora* on the BSBI database from 1057 unique grid references, at tetrad or better precision. Mean altitude for each grid cell was calculated and plotted against the number of unique grid references (Fig. 5).

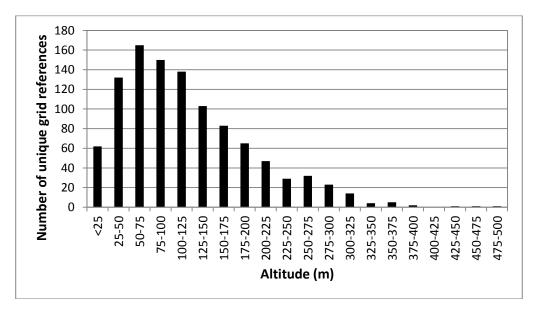


Figure 5. *Deschampsia cespitosa* subsp. *parviflora*. Number of unique location grid references x mean grid cell altitude (25 m class intervals).

The modal mean grid cell altitude is 50-75 m AOD, and 97% of locations are ≤300 m. A similar analysis was undertaken for all records of *D. cespitosa* on the BSBI database, excluding those of subsp. *parviflora*; 110,081 unique grid references. Compared to records only identified to species level, or ascribed explicitly to other infraspecific taxa, subsp. *parviflora* is proportionately more frequent in the altitude ranges 25-200 m and 250-275 m. Nearly all localised records of subsp. *parviflora* >300 m AOD are in Wales, the highest reported being at c.365 m AOD at Craig y Moch, Denbighshire (v.c.50).

In the broad sense, *D. cespitosa* reaches a maximum altitude of 1335 m AOD on Ben Nevis, West Inverness-shire (v.c.97). While many of the highest altitude records are of *D. cespitosa* subsp. *alpina* (Alpine Hair-grass), *D. cespitosa* subsp. *cespitosa* is found to at least 1000 m AOD in the Cairngorm Mountains, and probably higher.

Identification

A number of features have been reported to distinguish *D. cespitosa* subsp. *parviflora* from subsp. *cespitosa* (Table 3). These are discussed in turn, below.

Chiapella and Probatova (2003) put forward two discriminatory characters additional to those listed in Table 3. Awn length: exceeding (or not) the top of their lemmas in subsp. *parviflora*, cf not exceeding the top of their lemmas in subsp. *cespitosa*. Spikelets per panicle: 100-150 in subsp. *parviflora* cf <100 in subsp. *cespitosa*. I have not investigated either of these, but it should be noted that *D. cespitosa* is extremely variable (Cope & Gray 2009).

A combination of woodland or shaded habitat, bright green leaf colour, narrow leaves and delicate panicle, with small spikelets, is suggestive of subsp. *parviflora*. In combination, leaf blade scabridity on the adaxial surface, appearance of papillae on flat surfaces of adaxial ridges of the leaf, and (accurately measured) spikelet length, provide the most reliable means of distinguishing the two subspecies.

Habitat

Subspecies *parviflora* is very strongly associated with shaded habitats, principally woodland. I have not found it in fully open habitats. However, in itself, that association is insufficient to identify this taxon.

Leaf colour

Bright grass-green (Figs 2 and 3), cf the bluish, mid or dark green of subsp. *cespitosa*. This qualitative difference is consistent in the plants I have examined.

Leaf width

Viewing a whole tussock, the leaves of subsp. *parviflora* do tend to appear narrower than those of subsp. *cespitosa*. However, I failed to find a practical and unbiased method of measuring leaf widths; there is so much variation within a tussock. It is best considered a jizz feature, markedly narrow leaves being possibly suggestive of subsp. *parviflora*.

Leaf blade scabridity on the adaxial surface

The ridges on the adaxial (upper) surface of leaves of subsp. *cespitosa* are armed with forward pointing spines. Hold a leaf firmly between finger and thumb of one

hand; with your other hand squeeze the leaf blade between finger and the other thumb, and try to move your hand towards the base of the leaf. It will be difficult or impossible to slide your finger and thumb along the leaf in subsp. *cespitosa*; the leaf is likely to snap in fresh material. If you do the same with a leaf of subsp. *parviflora* your finger and thumb will slide, relatively easily along the leaf, though with some resistance. Test this with several leaves.

	<i>D. cespitosa</i> subsp. parviflora	D. cespitosa subsp. cespitosa
Habitat ^{2, 3}	Woodland; shade tolerant plant	More open habitats
Leaf colour ^{1, 3}	Bright green	Bluish-green; medium to dark green
Leaf width ⁴	Narrower than subsp. <i>cespitosa</i>	Wider than subsp. parviflora
Leaf blade scabridity on the adaxial surface ^{1, 3}	Less scabrid than subsp. <i>cespitosa</i>	Coarsely scabrid
Papillae ('spines' sensu McAllister) on flat surface of adaxial ridges of leaf ^{1, 3}	Appearing as light or yellowish green translucent spots (in living material)	Appearing as more opaque whitish green spots
Spikelet length (mean of 10 published ranges; original values at 0.5 mm precision) ²	2.1 - 3.3 mm	3.4 - 5.5 mm
Spikelet length (range of spikelet length measurements by author (this paper); 0.1 mm precision ³	2.6 - 3.8 mm	3.8 - 5.6 mm
Hairs at base of rhachilla ^{1, 6}	Shorter than rhachilla,	Usually longer than rhachilla
Hairs on rhachilla ¹	Less than half rhachilla length	More than half rhachilla length
Spikelet colour ⁵	Pale green	Green, dark green or violaceous, or a mix

Table 3. Deschampsia cespitosa. Distinguishing features of subspecies parviflora and cespitosa. Sources: ¹ McAllister (1998); ² Clapham et al (1987), Stace (2019), Sell and Murrell (1996), Rose (1989), Cope & Gray (2009), Parnell & Curtis (2012), Hubbard (1984), McAllister (1998), Chiapella and Probatova (2003); ³ Amphlett (this paper), ⁴ Cope and Gray (2009); ⁵ Chiapella and Probatova (2003); ⁶ Stace (2019).

Papillae on flat surface of adaxial ridges of leaf

The flat surfaces, either side of the ridges on the adaxial surface of leaves, support low rounded papillae. McAllister (1998) refers to these structures as 'spines', but that is a misleading description. At x10 magnification, they resemble stomata (or a

structure surrounding the stomata). However, at x30 they are revealed as papillae. The appearance of these papillae differs between the two subspecies, but to see this requires good illumination and a good quality hand lens. It is best to examine leaves under a low power stereo microscope, ensuring that the angle of incident illumination is kept constant. The appearance of the papillae is best assessed under medium intensity illumination. The papillae of subsp. *parviflora* are light or yellowish green, appearing as glistening, translucent dots, c.0.03 mm in diameter, while those of subsp. *cespitosa* are more easily seen, being larger (c.0.1 - 0.2 mm), and a more opaque whitish green.

Spikelet length

All published accounts refer to a difference in spikelet length. Nine Floras and other published accounts give mean minimum and maximum spikelet lengths (extreme values in brackets) of subsp. *parviflora* (2.0) 2.1-3.3 (3.5) mm and subsp. *cespitosa* (3.0) 3.5-5.7 (6.0) mm. The original values are only given to 0.5 mm precision.

To investigate this character further, I collected single, whole panicles, from 79 tussocks of *D. cespitosa*. Based on leaf colour, leaf blade scabridity on the adaxial surface, and appearance of papillae on the flat surface of adaxial ridges of the leaves, they were allocated to one or other of the subspecies. 42 tussocks were of subsp. parviflora (21 from Scotland (v.c.96) and 21 from England (v.c.s 39 and 57), and 37 tussocks were of subsp. cespitosa from Scotland (v.c.s 95 and 96). Spikelet lengths within a panicle are variable, and an attempt was made to collect an unbiased sample of lengths per panicle, by measuring spikelets from all parts of each panicle. Ten spikelets were measured per panicle, and the mean length calculated. Lengths were measured to 0.1 mm precision, using a stereo microscope with a calibrated eyepiece graticule. Spikelet length was defined as the straight-line distance from the lowest point of green tissue at the base of the lowest glume to the tip of the hyaline apex of the apical lemma. It is very difficult to accurately measure spikelet lengths in the field. The position of the hyaline apices of the lemmas are easily misjudged, and accurate measurements obtained under a microscope are usually longer than those estimated in the field.

Mean spikelet lengths are shown in Figure 6. Although Cope and Gray (2009) stated that variation in this character is continuous, on the basis of my results it is markedly bimodal. Ranges of mean spikelet lengths in the plants sampled were subsp. *parviflora* 2.6 - 3.8 mm and subsp. *cespitosa* 3.8 - 5.6 mm. The sampled Scottish plants of subsp. *parviflora* had slightly longer spikelets than the sampled English plants, median 3.4 cf 3.1 mm (p<0.05, Mann Whitney U-test). Insufficient separate populations have been sampled to judge if this difference is of biological interest. That plants differentiated on other morphological grounds differed in spikelet length, adds weight to the distinctiveness of the two subspecies.

Apparently intermediate forms do occur. Two examples measured had mean spikelet lengths of 3.4 and 3.7 mm. Once I had found subsp. *parviflora* in v.c.96, and gained some appreciation of its preferred habitat, my searching and sampling may have been biased to finding 'good' examples of this subspecies, and I may have avoided habitats where plants were less distinctive. I have looked for subsp. *parviflora* under *A. glutinosa* along the banks of the River Spey in Moray v.c.95 and though I have found plants with something of the appearance of this subspecies,

none have (to date) been convincing. These plants are not included in the above measurements.

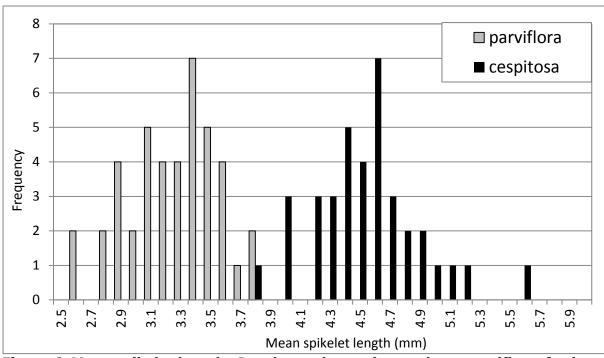


Figure 6. Mean spikelet length, *Deschampsia cespitosa* subsp. *parviflora* cf subsp. *cespitosa*.

Rhachilla hairs

The relative length of hairs at the base of, and on the rhachilla, I found an impractical character. It is difficult to dissect individual spikelets, and there remains the problem of classifying hairs that are \pm the same length as the supposedly discriminating character.

Spikelet colour

Spikelets of subsp. *parviflora* are pale green, and those of subsp. *cespitosa* are often violaceous, but I have not investigated if the colour difference is reliably consistent. It would, anyway, only be applicable to fresh material.

Conclusion

Deschampsia cespitosa subsp. *parviflora* is a distinct taxon, which can be distinguished in the great majority of cases from subsp. *cespitosa* by a combination of quantitative and qualitative characters. The taxon was not recognised from a European perspective by Clarke (1980), but has been included in Floras of the British Isles since Clapham et al (1952), and was accepted by Chiapella (2000) in his review of *D. cespitosa* in central and northern Europe.

Of 441 hectads in which subsp. *parviflora* has been recorded in Britain and Ireland, it was first recorded in 381 hectads (86%) post-1986. Records from several vice-counties where subsp. *parviflora* is now considered to be fairly frequent, show a marked increase more recently: Derbyshire (v.c.57) from 1997; West Lancashire (v.c.60) from 1998; Cheshire (v.c.58) from 2000; and Worcestershire (v.c.37) from

2003. There is no reason to suspect that this subspecies is increasing; rather that it had previously been overlooked.

In the course of general botanical recording in north Scotland over the last two years (mainly in v.c.96), of 135 locations where I noted *D. cespitosa*, <5% supported subsp. *parviflora*. Hence in northern Scotland, subsp. *cespitosa* is by far the commoner taxon.

References

- Chiapella, J. 2000. The *Deschampsia cespitosa* complex in central and northern Europe: a morphological analysis. *Botanical Journal of the Linnean Society*, 134: 495-512.
- Chiapella, J. & Probatova, N.S. 2003. The *Deschampsia cespitosa* complex (*Poaceae: Aveneae*) with special reference to Russia. *Botanical Journal of the Linnean Society*, 142: 213–228.
- Clapham, A.R., Tutin, T.G. & Warburg, E.F. 1952. *Flora of the British Isles*. Cambridge: Cambridge University Press.
- Clapham, A.R., Tutin, T.G. & Moore, D.N. 1987. *Flora of the British Isles*. Cambridge: Cambridge University Press.
- Clarke, G.C.S. 1980. *Deschampsia* account, In Tutin, T.G., Heywood, V.H., Burges, N.A., Moore, D.M., Valentine, D.H., Walters, S.M. & Webb, D.A., *Flora Europaea*, Volume 5. Cambridge: Cambridge University Press.
- Cope, T. & Gray, A. 2009. Grasses of the British Isles. BSBI: London.
- Dines, T. 2000. A little more Atlas recording in Ireland. BSBI News 84: 78-79.
- Farragher, M.A. 1969. *Deschampsia caespitosa* (L.) Beauv. *var parviflora* (Thuill.) Coss. and Germ. *The Irish Naturalists' Journal*: 16, No. 6, p. 177.
- Hubbard, C.E. 1984. *Grasses. A guide to their Structure, Identification, Uses and Distribution in the British Isles.* London: Penguin.
- McAllister, H. 1988. *Deschampsia cespitosa* account, In Rich, T.C.G. & Rich, M.D.B., *Plant Crib*. London: BSBI.
- McAllister, H. 1998. *Deschampsia cespitosa* account, In Rich, T.C.G. & Jermy, A.C., *Plant Crib 1998.* London: BSBI.
- Parnell, J. & Curtis, T. 2012. Webb's An Irish Flora. Cork: Cork University Press.
- Preston, C.D., Pearman, D.A. & Dines, T.D. 2002. *New Atlas of the British and Irish Flora*. Oxford: Oxford University Press.
- Rose, F. 1989. *Colour Identification Guide to the Grasses, Sedges, Rushes and Ferns of the British Isles and north-western Europe.* London: Viking.
- Stace, C.A. 2019. *New Flora of the British Isles*. 4th ed. Middlewood Green: C & M Floristics.
- Sell, P. and Murrell, G. 1996. *Flora of Great Britain and Ireland*. Volume 5. Cambridge: Cambridge University Press.

Copyright retained by author(s). Published by BSBI under the terms of the <u>Creative</u> Commons Attribution 4.0 International Public License.

ISSN: 2632-4970

https://doi.org/10.33928/bib.2019.01.117